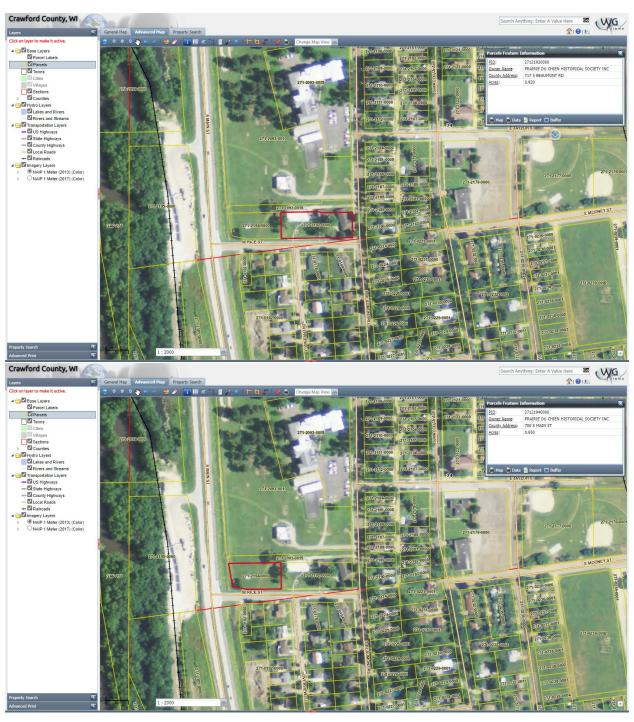
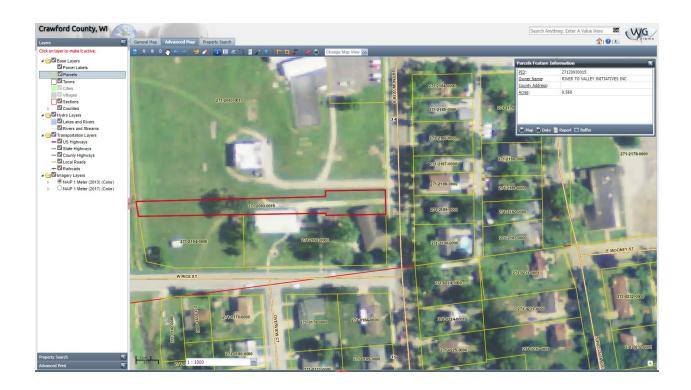
Documentation requested for each Interpretive Center:

- Location/Mapping
 - o Tax parcel maps show extent of the property, access points, parking, etc. (pg. 2&3)
 - GoogleMaps directions/view show main highways, should provide directions to and from the Great River Road (pg. 4)
- Signing
 - o GIS map provide details like latitude/longitude, location, age, condition, etc. (pg. 5)
 - Picture inventory include all signs leading to/from the Great River Road to the IC (ahead, at/turn, etc.) (pgs. 6-7)

Tax parcel maps

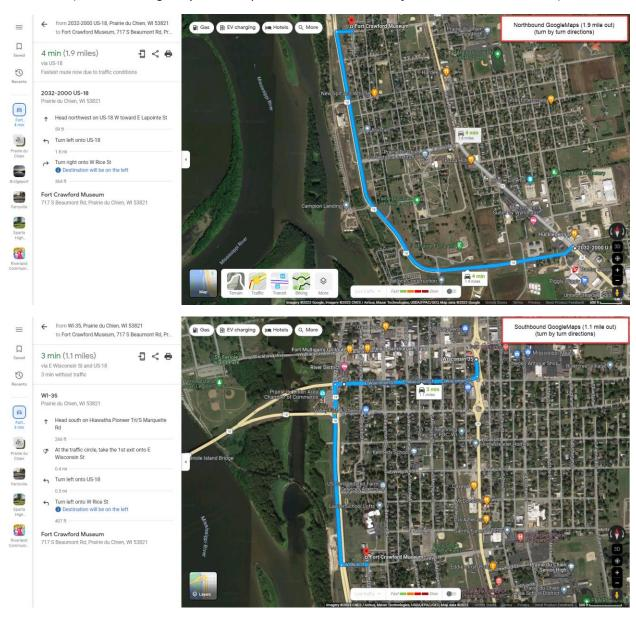
(Show extent of the property, access points, parking, etc.)





GoogleMaps directions/view

(Show main highways, should provide directions to and from the Great River Road)



<u> Signing – GIS map</u>

(Provide details like latitude/longitude, location, age, condition, etc.)

NO EXISTING STATE ISSUED SIGNS FOR FORT CRAWFORD MUSEUM – THEREFORE NO GIS MAP

Signing – Picture inventory

(Include all signs leading to/from the Great River Road to the IC (ahead, at/turn, etc.)



